

# **ENVIRONMENTAL BULLETIN OF SANTORINI AIRPORT (JTR)**

## Reference year 2022

Fraport Regional Airports of Greece B S.A.

**Issue July 2023** 



BLANK PAGE



#### **Contents**

Conte	ents	3
1.	INTRODUCTION	2
1.1.	Location	4
1.2.	Administration	4
1.3.	Environmental licensing	
1.4.	Airport Basic Data	
1.5.	Airport facilities	
1.5.1. 1.5.2.		
_		
2. 2.1.	TRAFFIC DATA STATISTICS	
2.1.	High season traffic data	
2.3.	Low season traffic data	
3.	AIRCRAFT NOISE	
3.1.	Noise measurements during the reference year	
3.2.	Noise levels calculation based on noise simulation software	9
4.	AIR QUALITY	10
4.1.	Air quality measurements during the reference year	10
4.2.	Air pollutants emission and dispersion modelling	11
<b>5</b> .	WASTE MANAGEMENT	15
6.	ECOSYSTEM AROUND THE AIRORT	16
6.1.	Flora-Fauna	16
<b>7</b> .	WILDLIFE HAZARD MANAGEMENT	17
8.	CULTURAL HERITAGE	18
9.	RESOURCES CONSUMPTION	19
9.1.	Energy consumption	
9.2.	Fuel consumption	
9.3.	Heating oil or natural gas consumption	
9.4. 9.5.	Fuel consumption for generator	
10.	GREENHOUSE GAS EMISSIONS & CARBON FOOTPRINT	
11.	HUMAN COMSUMPTION WATER MONITORING PROGRAM	
12.	RAINWATER	
13.	GROUNDWATER AND/OR SOIL AND/OR SOIL GAS MONITORING	23
11	SEWAGE TREATMENT AND DISPOSAL	2/



#### 1. INTRODUCTION

#### 1.1. Location

The airport of Santorini is located at the east part of the Cycladic island of Santorini, near the settlement Monolithos, at a distance of approximately 6km to the south-east of the town of Thira (Fira), the capital of the island.

#### 1.2. Administration

The airport administratively belongs to the Municipal Unit of Thira of the Municipality of Thira of the homonym Regional Unit that belongs to the Region of South Aegean. The airport is within the limits of the Local Communities of Vothonas and Exo Gonia and of the Municipal Communities of Messaria, of the Municipal Unit of Thira.

#### 1.3. Environmental licensing

Approved Environmental Terms		
E.T. Decision Reference number	51227/25.10.2016	
E.T. Amendment Decision Reference	1758/23.01.2018	
Number	12710/861/03.02.2023	

#### 1.4. Airport Basic Data

Airport name IATA / ICAO	JTR / LGSR
Airport location – Airport Reference Point (ARP)	Latitude: 36° 23' 57" N Longitude: 25° 28' 45" E
Altitude	37.5m
Number of runways	1
Operation hours (summer)	00:00-23:59
Operation hours (winter)	06:30 – 22:15

Runways	L	_ength/Widt	th	Co	ode	
Runway	2	2,125m x 30m 15L/33R				
Full length of parallel taxiway		16R/34L - 2,122m				
Number of taxiways		5				
	A	В	С	D	Е	
Apron capacity —	-	-	4	1	-	
Employees		High season (31.08.2022)			eason .2022)	
Fraport Greece (FG) employees		44		3	34	
Employees of other companies		826			472	

1	[erminal	
7	Total area (m²)	15.412



Other buildings and service/storage areas		
)	RFF Station (m <sup>2</sup> )	1.144

Parking Areas	
Car parking spaces	146
Bus parking spaces	12
Taxi parking spaces	22

#### 1.5. Airport facilities

#### 1.5.1. Fuel Handlers

Number of fuel handler companies	
Number of fuel handler companies operating at the Airport	2

Installations inside the airport	EKO	GISSCO	HAFCO
Environmental Management System (EMS)	YES	YES	Not operating at the airport

#### 1.5.2. Ground Handlers

Number of ground handler companies	
Number of ground handler companies operating at the Airport	3

Installations inside the airport	SKYSERV	SWISSPORT	GOLDAIR
Environmental Management System (EMS)	YES	YES	YES



## 2. TRAFFIC DATA STATISTICS

#### 2.1. Annual Traffic Data

Annual Traffic Data for the year 2022	
Overall Annual Air Traffic Movements <sup>1</sup>	24.337
Percent of increase or decrease in relation to the previous year	51,5%
Annual passenger traffic	2.744.651
Percent of increase or decrease in relation to the previous year	77,5%
Annual cargo transferred (tn)	54
Percent of increase or decrease in relation to the previous year	-7,3%

Aircraft types Prevailing aircraft types for domestic flights	
Aircraft type	No. of flights
AT76	4.141
A320	1.502
A319	1.140
B73H	890
A21N	647
AT72	528
A32A	447
A20N	343
DH8D	315
AT75	306
Other	1.557
Prevailing aircraft types for international flights	
Aircraft type	No. of flights
A320	3.541
В73Н	1.692
A32A	1.593
B738	1.158
A321	746
A319	724
A20N	614
A32B	376
A21N	333
7M8	318
Other	1.426

<sup>&</sup>lt;sup>1</sup> Military and training flights not included.



#### 2.2. High season traffic data

High season traffic data (June-September)		
Highest traffic month	July	
Air traffic movements during the month with highest traffic	4.404	
Air traffic movements daily average number during the month with highest traffic	142	

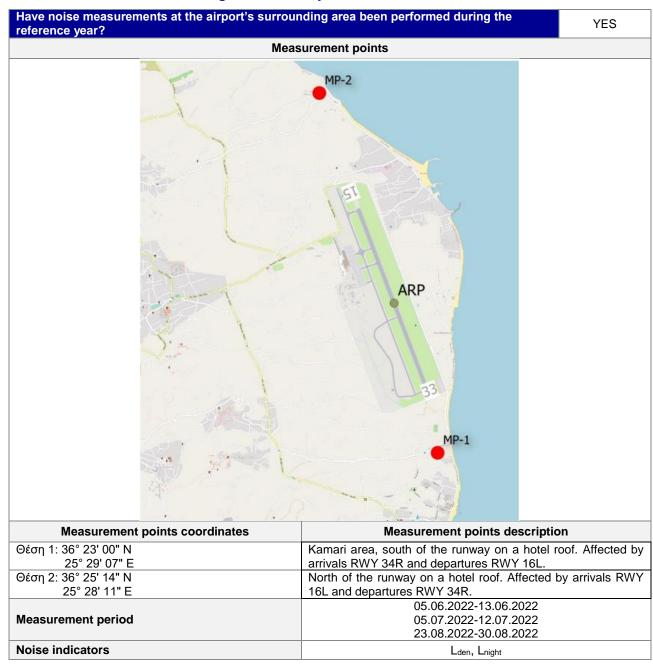
#### 2.3. Low season traffic data

Low season traffic data (October-May)		
Lowest traffic month	January	
Air traffic movements during the month with lowest traffic	298	
Air traffic movements daily average number during the month with lowest traffic	10	



#### 3. AIRCRAFT NOISE

#### 3.1. Noise measurements during the reference year

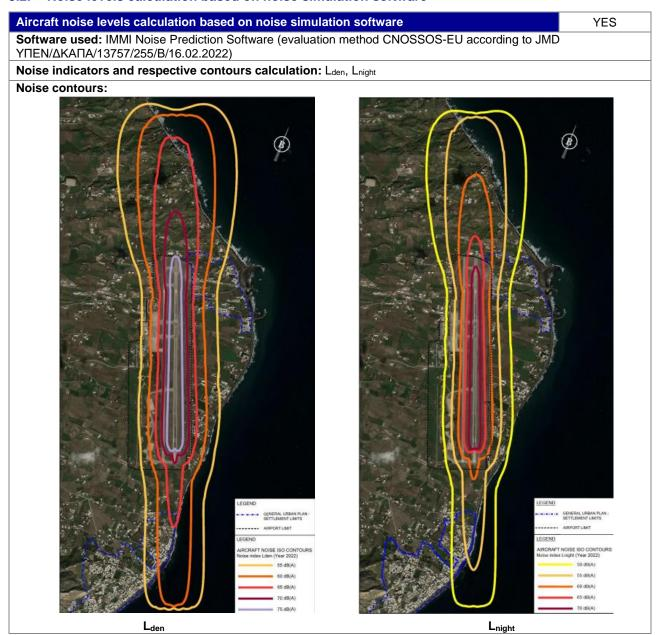


#### **Summary of measurement results:**

Noise levels are monitored according to the airport's monitoring program and new approves environmental terms. Exceedances of noise indicators levels L<sub>den</sub>=70 dB(A) and L<sub>night</sub>=60 dB(A) were observed in July & August.



#### 3.2. Noise levels calculation based on noise simulation software



#### Summary of results:

According to the results, there are 6 buildings in noise contour Lnight=60-65 dB(A). For the year 2022, no other buildings inside official settlement boundaries were found to be exposed to noise levels higher than the limits L<sub>den</sub>=70 dB(A) and L<sub>night</sub>=60 dB(A).



#### 4. AIR QUALITY

#### 4.1. Air quality measurements during the reference year

Measurement points

Approximately 1 km from the runway end at the parking area of hotel.

#### Summary of measurement results:

Measurement period:

Pollutants measured:

Air quality is monitored according to the airport's monitoring program and new approved environmental terms. No exceedance of the air quality limits was observed.

PM<sub>10</sub>, PM<sub>2,5</sub>, NO<sub>2</sub>, SO<sub>2</sub>, C<sub>6</sub>H<sub>6</sub>, O<sub>3</sub>, CO

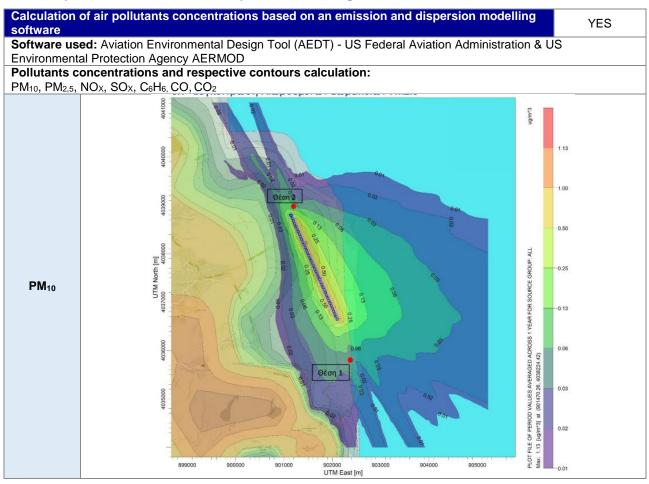
10.01.2022 - 27.01.2022 30.05.2022 - 14.06.2022

19.07.2022 - 04.08.202205.08.2022 - 22.08.2022

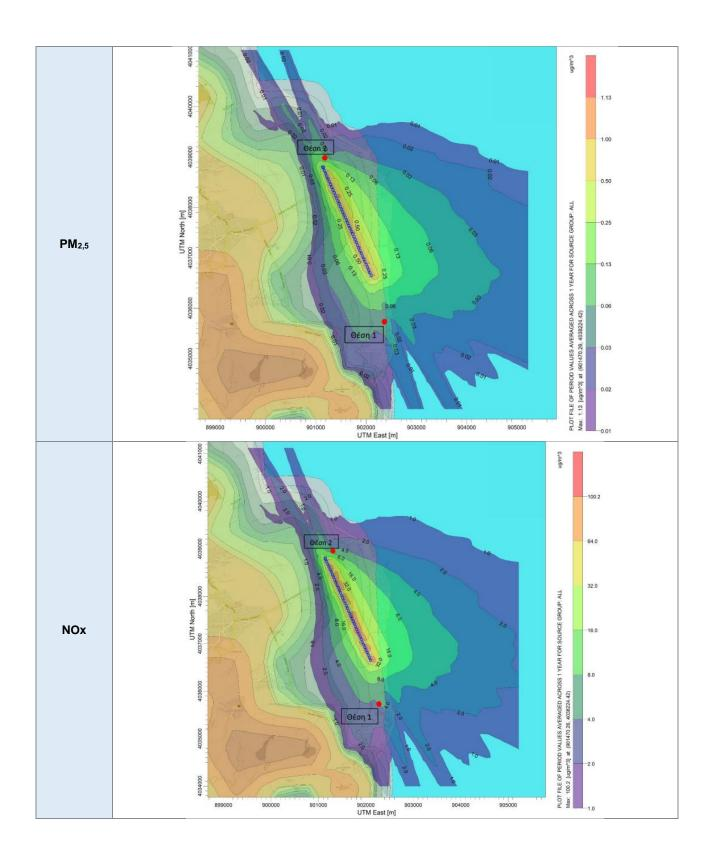
It is noted that some individual exceedances for the O<sub>3</sub> pollutant mean values were recorded.



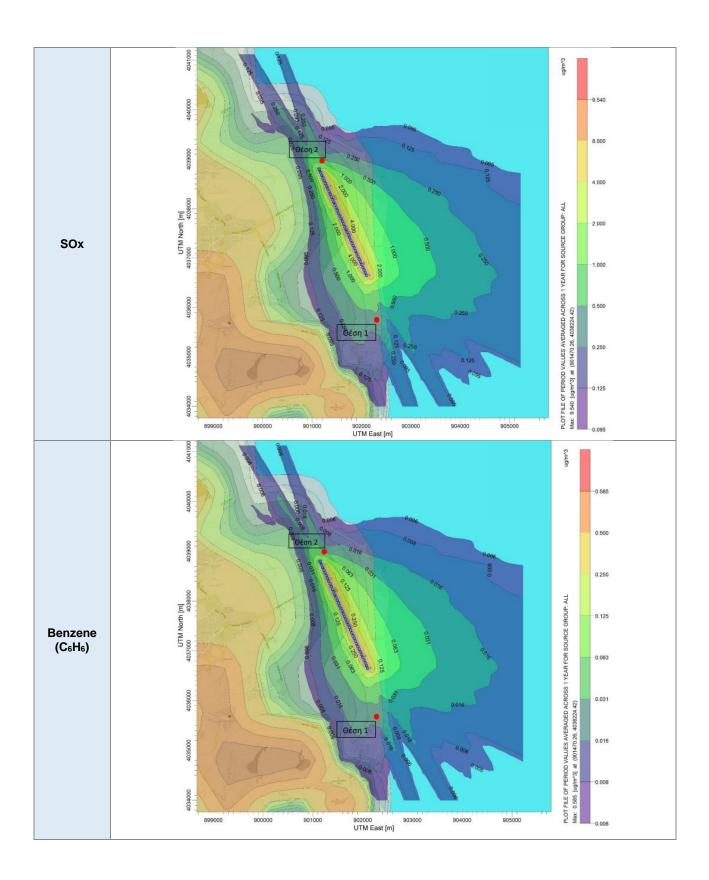
#### 4.2. Air pollutants emission and dispersion modelling



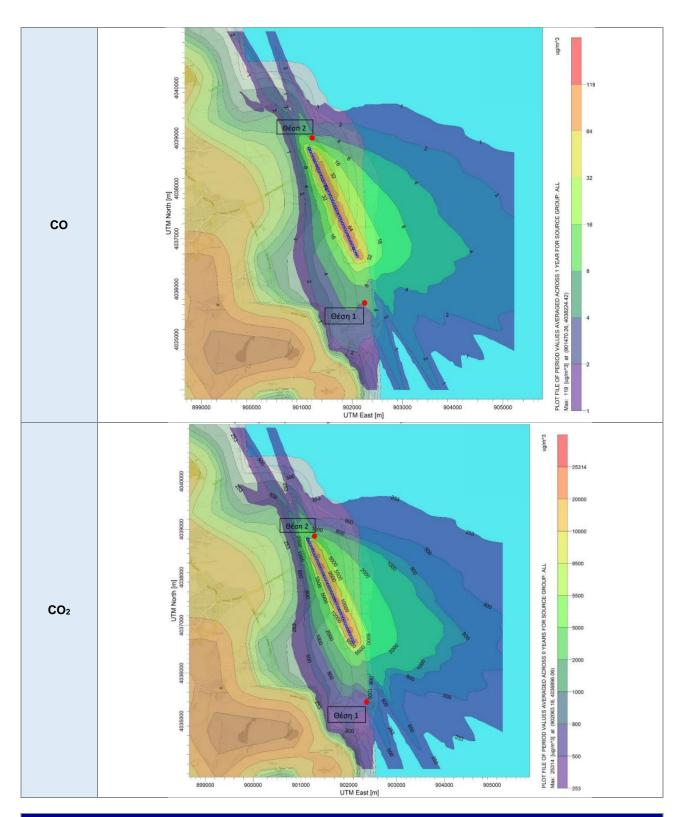












#### Summary of results:

Air quality is monitored according to the airport's monitoring program. No exceedance of the air quality limits was observed.



#### 5. WASTE MANAGEMENT

Waste	Collection	Management/Disposal	
Recyclables	Separate collection by licensed	Disposal at material recovery facility	
(paper, plastic, metals, glass)	private company.	or transshipment for recycling	
Residues (Mixed Waste) and Bulky	Collection by licensed private	Disposal in Santorini landfill	
Waste	company		

#### Notes:

- 1. Regarding the different categories of the MSW (recyclables, mixed waste, bulky waste), the Airport Users handle their waste together with Fraport Greece B (central management).
- 2. Regarding the "alternative management' waste categories (Waste lubricant oil WLO, WEEE, etc.):
  - i. Waste Lubricant Oil (WLO): Collection and management by authorized collector "CYTOP S.A."
  - ii. Waste Electrical & Electronic Equipment (WEEE): Collection and management by alternative management system "Appliances Recycling S.A."
  - iii. Accumulators: Collection and management by alternative management system "Re-Battery S.A."
  - iv. Small batteries: Collection and management by alternative management system "AFIS S.A."
  - v. Used tires: Collection and management by alternative management system "ECOELASTIKA S.A."
- The total quantities of the hazardous waste further to the above-mentioned and produced at the airport, are managed by licensed private companies which have a contract with Fraport Greece B, according to the provisions of the legislation in force.
- 4. The total quantities of the produced waste by category resulting from all activities of the airport, the collectors and final recipients, are recorded by Fraport Greece B and submitted in the Electronic Waste Registry of the Ministry for Environment and Energy via the Annual Waste Producer Report according to the provisions of the legislation in force.

## Environmental Bulletin of Santorini Airport (JTR) - 2022 Fraport



#### **ECOSYSTEM AROUND THE AIRORT** 6.

#### 6.1. Flora-Fauna

Flora	
Are there protected zones of vegetation/habitats in the broader airport area?	YES
(if YES) Short description: Santorini airport is near to the Natura 2000 site:  • GR4220003 Santorini: Nea and Palia Kameni-Profitis Ilias (Area: 1,219.44ha)	
Fauna	
Are there protected species of fauna/birds in the broader airport area?	YES
(if YES) Short description:	
The Important Bird Area GR158: Christiana and Aspronisi islets, Thira is close to Santorini airport (Area: 157.82ha).  The protected bird species that have been observed at Santorini airport since April 2017 are presented below:  Collared pratincole (Glareola pratincola), Eurasian spoonbill (Platalea leucorodia), Eurasian stone-curlew (Burhinus oedicnemus), Eurasian skylark (Alauda arvensis), European turtle-dove (Streptopelia turtur), Great egret (Casmerodius albus), Isabelline wheatear (Oenanthe isabellina), Long-legged buzzard (Buteo rufinus), Marsh harrier (Circus aeruginosus), Montagu's harrier (Circus pygargus), Pallid harrier (Circus macrourus), White stork (Ciconia ciconia)	



#### 7. WILDLIFE HAZARD MANAGEMENT

Wildlife strikes and wildlife hazard management measures		
Wildlife species that suffered a strike	Strikes (%)	
Gulls	67%	
Birds of prey	13%	
Small passerines	7%	
Pigeons	7%	
Waders	6%	

#### Wildlife strike risk mitigation measures:

The presence and behavior of wildlife species at Santorini airport is monitored in regular intervals, daily, from dawn to dusk. Some of the wildlife control methods applied at Santorini airport are: distress calls (bioacoustics), digital sounds, anti-bird laser, etc. Preventive long-term actions that are mainly related to habitat management measures (e.g. grass cutting, water body management) are also taken to further reduce the presence of species constituting a risk to flight safety. In addition, a NOTAM is published and regularly updated.



## 8. CULTURAL HERITAGE

Have new cultural heritage properties been discovered during the reporting period?	NO
(if YES) Details provided in the table below:	

Location	Date of discovery	Type of discovery	Additional protection measures taken



#### 9. RESOURCES CONSUMPTION

#### 9.1. Energy consumption

Energy consumption (monthly electric energy consumption, in Kwh)		
Total annual electric energy consumption (in Kwh)	3.618.560,70	

#### 9.2. Fuel consumption

Fuel consumption		
Number of FG vehicles at the airport	10	
Total annual fuel concumption	Diesel (It) 19.080,77	
Total annual fuel consumption	Unleaded gasoline (lt) 17.617,93	

#### 9.3. Heating oil or natural gas consumption

Heating oil or natural gas consumption	
Total annual heating oil consumption (It)	_*
Total annual heating natural gas consumption (m³)	N/A

<sup>\*</sup>Heating and air conditioning is performed via heat pumps

#### 9.4. Fuel consumption for generator

Fuel consumption	
Total annual consumption (It)	2.468,24

#### 9.5. Water consumption

Water consumption	
Total annual consumption (m³)	20.633,00



#### 10. GREENHOUSE GAS EMISSIONS & CARBON FOOTPRINT

Greenhouse gas emissions that were included in the carbon footprint calculation are the CO<sub>2</sub> emissions included in scope 1 & 2 of the GHG protocol:

- Scope 1: Direct GHG emissions that occur from sources that are owned and/or controlled by the airport,
- Scope 2: Indirect GHG emissions from the generation of purchased electricity, steam, heat or cooling consumed by the airport.

Source Flows	Total CO₂ Emissions (t) 2022
Direct emissions form heating fuel (scope 1)	0,0
Direct emissions from fuel used for fleet vehicles (scope 1)	94,50
Direct emissions from fuel used for generators (scope 1)	6,59
Indirect emissions from refrigerants (scope 1)	0,0
Indirect emissions from electricity consumption (scope 2)	1.519,87
Total (t)	1.620,9
Kg CO <sub>2</sub> /passenger	0,59

#### Notes:

Fraport Greece B is committed to the monitoring, management and reduction of its airports carbon footprint. In order for this target to be achieved:

- Direct and indirect carbon emissions from all the emission sources in the airports' boundaries are calculated and reported, based on the GHG Protocol (scope 1 & 2)
- The airport is certified according to ACA (Airport Carbon Accreditation), Level-1



#### 11. HUMAN COMSUMPTION WATER MONITORING PROGRAM

Human consumption water quality	
Water supply (public water network or airport's boreholes)	Airport boreholes
Is sampling of the airport's water network performed?	YES
(if YES) Sampling frequency:	Quarterly

**Summary of results:** The results of the chemical analyses show that the water supplied from the boreholes of the airport <u>is not potable</u> due to the existence of high concentrations of Sodium and Chlorine (brackish water) and Arsenic (due to volcanic rocks). The rest of the results of the microbiological and chemical analyses show that the parameters analysed as regards the airport's water network are <u>within the legislative limits</u> defined by the Ministerial Decision Γ1 (δ)/ΓΠ οικ. 67322/ GG 3282 B/19-9-2017 regarding the quality of human consumption water.



#### 12. RAINWATER

RAINWATER (collection, treatment disposal and recipient)		
Area Collection/treatment/disposal [YES/I		[YES/NO]
Apron and manoeuvring area	Collected in drainage ditches leading to the sea	YES
Other runoffs (runway etc.) Collected in drainage ditches leading to the sea		YES
Treatment of rainwater by oil-separator		YES

Rainwater quality	
Is sampling of the airport's rainwater performed?	YES
(if YES) Sampling frequency:	Yearly
Parameters analyzed: pH, conductivity,TSS, DO, NO <sub>3</sub> , NO <sub>2</sub> , Oil & grease, BOD, COD, Total P (TPH), PAHs, BTEX, Heavy metals PCBs, Detergents	etroleum Hydrocarbons

#### Summary of results:

Surface rainwater quality is monitored according to the airport's monitoring program. Due to the absence of designated recipients and relevant national quality limits for surface rainwater, the Environmental Health & Safety Guidelines of the International Finance Corporation (IFC) are adopted. Surface rainwater monitoring for 2022, was not performed.

groundwater and air from the Fuel Handlers is not foreseen for the year 2022.



#### 13. GROUNDWATER AND/OR SOIL AND/OR SOIL GAS MONITORING

Groundwater and/or soil and/or soil gas quality	
Is sampling of the airport's groundwater and/or soil and/or soil gas performed?	YES
(if YES) Sampling frequency:	Yearly
Parameters analyzed: Volatile hydrocarbons, aliphatic, aromatic and chlorinated (soil gas)	
Summary of results:	
Groundwater quality is monitored according to the airport's monitoring program. The results of the analyses from the airport's boreholes indicate that no pollution is present. According to the approved environmental terms, monitoring of	



#### 14. SEWAGE TREATMENT AND DISPOSAL

Sewage	
Sewage network to the municipal waste water treatment plant (WWTP)	YES
Autonomous airport's waste water treatment plant (WWTP)	NO

## Blue water Collection and disposal: Collection in watertight tank and disposal to the municipal sewage network.

Waste water treatment plant description (where applicable)  Description of characteristics and condition of the airport's WWTP including possible problems. Type and frequency of the effluent quality measurements.	
Degree of treatment of airport's WWTP	N/A
Treatment method	N/A
Disposal of treated wastewater	N/A
Sludge disposal	N/A
Sampling frequency of WWTP effluent	N/A
Parameters analyzed	N/A
Summary of quality of WWTP effluent	N/A